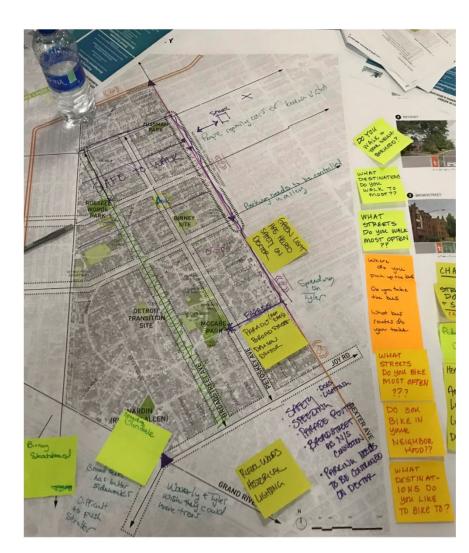


### Feedback from April 2018 Community Meeting



**Safety** is the #1 concern

There is great interest in re-establishing the parade route

Broadstreet is an important north-south connection in the neighborhood.

Need better parking solutions along Dexter.

MOBILITY

# Feedback from May 2018 Focus groups

MOBILITY

#### Integrate Art and Activate the Street: Groundplane





Adding movable planters to beautify the right-of-way







Add seating and communal space





- Community members present felt that closing Broadstreet at Davison was the best option to increase safety.
- Many people were interested in activating vacant spaces for gathering spaces.
- Community members were interested in Elmhurst as a potential Greenway connector.

### STREETSCAPE CONCEPT


IMPROVE NEIGHBORHOOD CONNECTIONS TO INCREASE TRAVELER SAFETY AND ENHANCE RETAIL CORRIDORS



### **Mobility Goals**

- 1. Make the street attractive for new business opportunities
- 2. Improve connections to make it easier to travel to and from the neighborhood for all users

3. Modify the street to reduce vehicular and pedestrian crashes



### **Invest in Dexter Avenue**

1230+5

#### **Enhance and attract retail opportunities**

- mil

STREET-SCAPE **Streetscape:** The visual elements of a street, including the road, adjoining buildings, sidewalks, street furniture, trees and open spaces, etc, that combine to form the street's character.

These elements can be used to manage traffic in order to increase safety and support retail activity.



### **Dexter Avenue** Existing Streetscape Conditions



### Dexter Avenue Streetscape Opportunities:

- Gathering spaces
- Street furniture
- Defined parking
- Bike lanes
- Improve sidewalks
- Trees
- Landscaping
- Art
- Banners
- Lighting



#### Islandview & Greater Villages Neighborhood Framework

STREET-SCAPE



#### Islandview & Greater Villages Neighborhood Framework

+++

Construction

Begins March 2019 STREET-SCAPE

Would you like to help design streetscaping improvements on Dexter?

STREET SCAPE

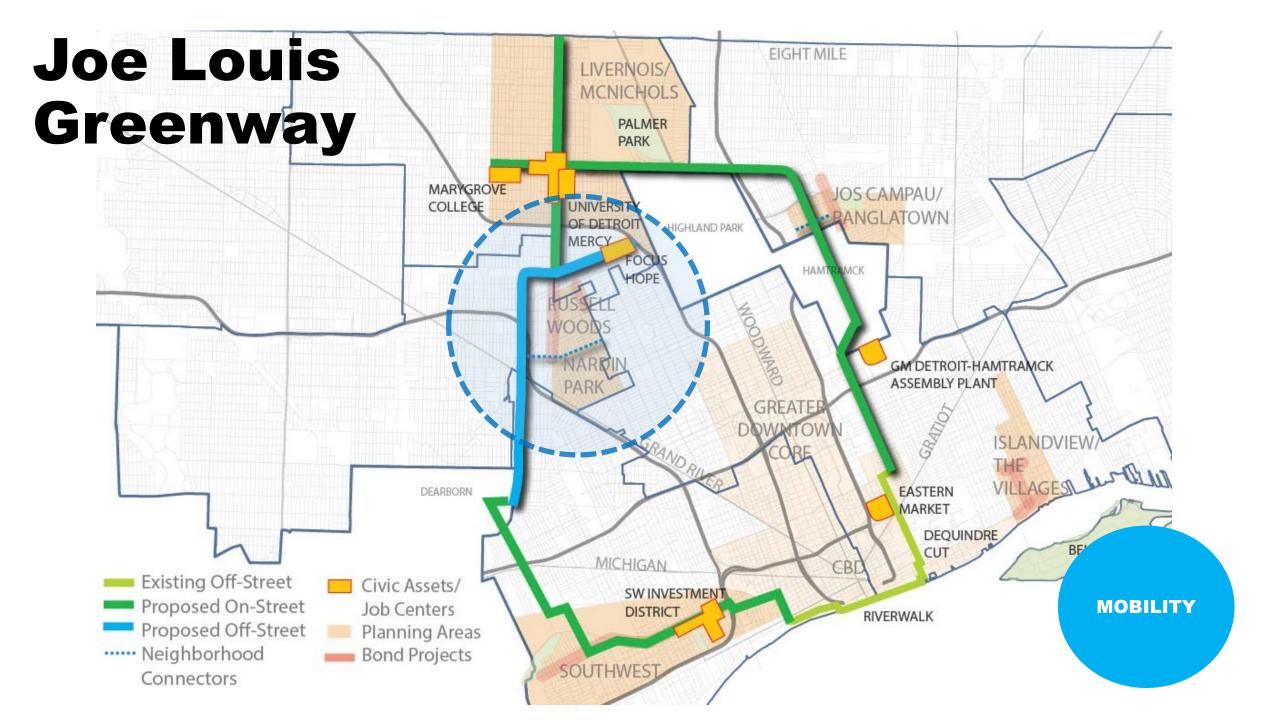
### **GREENWAYS:** Improve Connections



A Greenway is a network of open space, trails, and bike lanes for walking, jogging, biking and roller-blading that links neighborhoods and destinations such as parks, schools, libraries and shopping areas.

MOBILITY

#### **Dequindre Cut**



Detroit Bicycle Culture: Over 60 neighborhood bicycle clubs.

### Your local clubs:

- Motown Trailblaizerz
- D West Riderz

The 2<sup>nd</sup> highest bike fatality rate among US cities



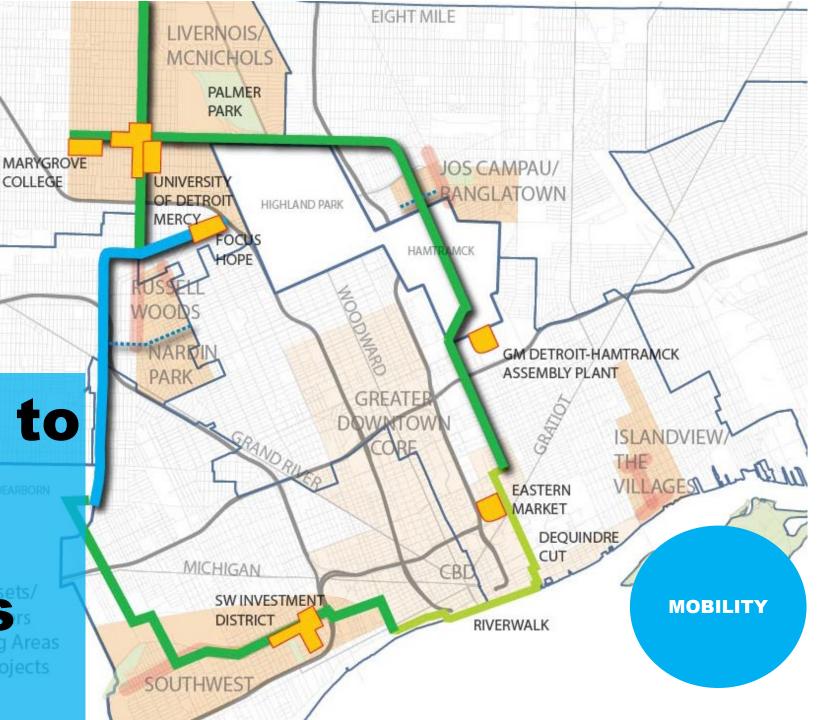
### **Joe Louis Greenway Timeline**



# **Joe Louis** Greenway

COLLEGE

### **Please come to** the tables to talk about opportunities to connect?




## IMPROVING SAFETY




#### **Davison Avenue**



#### Do you have concerns about crashes on Davison?



#### **Broadstreet Avenue**



**Zussman Park** 

### **1. Dexter**

## 2. Joe Louis Greenway

Please come to the tables to talk Dexter and the Joe Louis Greenway?

