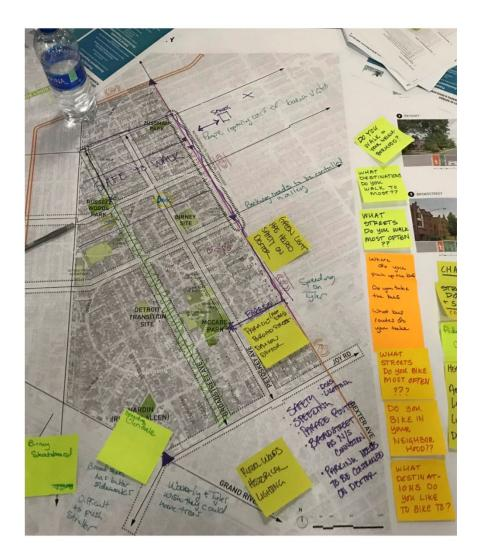
MOBILITY AND STREETSCAPE



Feedback from April 2018 Community Meeting

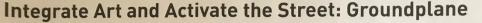


- Safety in the #1 concern.
- There is great interest in
- re-establishing the parade route.
- Broadstreet is an important north-south connection in the neighborhood.
- Need better parking solutions along Dexter.

MOBILITY

Feedback from May 2018 Focus groups

MOBILITY











Add seating and communal space






Community members were:

- concerned about safety issues at Broadstreet at Davison
- interested in activating vacant spaces as gathering spaces.
- interested in Elmhurst as a potential Joe Louis Greenway connector.

Community Goals

1. Make the street attractive for new businesses

- 2. Make travel easier to and from the neighborhood for all users
- 3. Improve safety to reduce pedestrian and bicycle crashes



DEXTER AVENUE STREETSCAPE

Dexter Avenue:

Make the street attractive for new businesses



Dexter Streetscape Options

- Gathering spaces
- Street furniture
- Defined parking
- Bike lanes
- Improve sidewalks
- Trees
- Landscaping
- Art
- Banners
- Lighting



Dexter Comment Cards

- Wider sidewalks and bike racks
- Restore buildings, trees, restaurants, cafes, coffee shops, murals, art!
- Flower pots withflowers, better bus stop shelters, bicycle racks, large cross walk markings
- Safe bike lanes, on –street parking, planter protected bike parking, slower traffic
- Fullerton needs repair
- Signal and Dexter



Dexter Avenue Existing Streetscape

ONLY

11'

97

10

On average 8,400 cars Traveled on Dexter between Davison and Fullerton Daily in 2013


101

Dexter Avenue Existing Streetscape Node 1: Davison to Buena Vista

- Existing active businesses
- High speed traffic and crash rate
- Two city owned buildings
- One large area of city owned lots
- Narrow sidewalks
- Bike lanes
- Opportunity for mural at Tyler

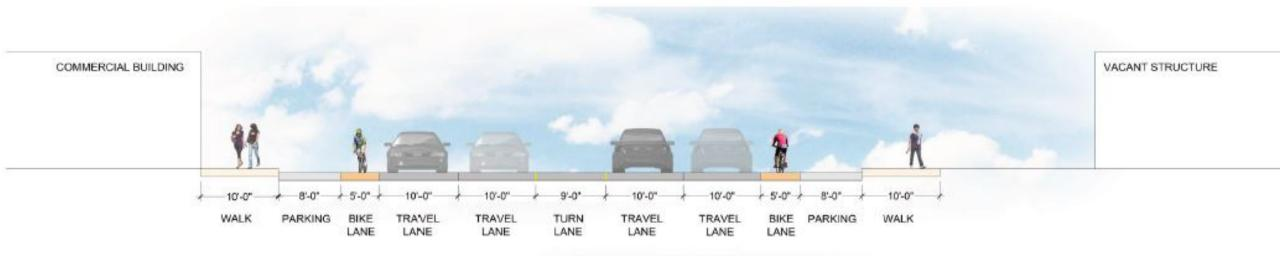


Dexter Avenue Node 1 Existing Streetscape





Dexter Streetscape – Node 1 Option 1 – Enhance existing



- Four lanes of traffic with turn lane
- Parking both sides of street
- Unprotected bike lanes
- Narrow sidewalks



Dexter Streetscape – Node 1 Option 1 Improvements Pedestrian Bulbouts

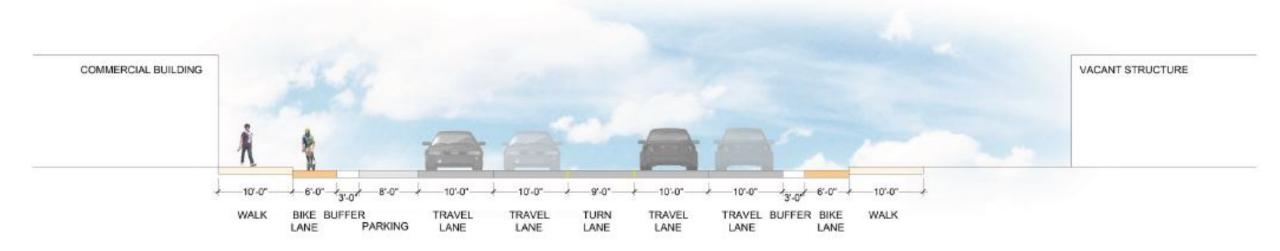


Dexter Streetscape – Node 1 Option 1 Improvements Midblock Medians





Dexter Streetscape – Node 1 Option 2



- Four lanes of traffic with turn lane
- Parking only on west side of street
- Protected bike lanes



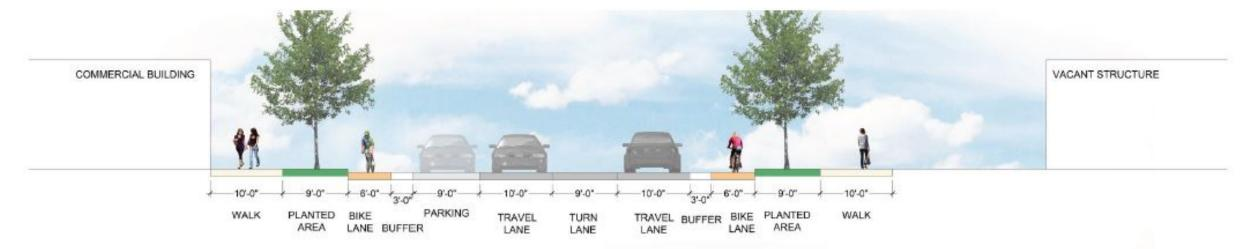
Dexter Streetscape – Node 1 Option 2 Improvements Protected bike lanes

1 - Wanta

Dexter Streetscape – Node 1 Option 2 Improvements Protected bike lanes



Dexter Streetscape Option 3




- Two lanes of traffic with turn lane
- Parking <u>only</u> on west side of street
- Protected bike lanes
- Widen sidewalk on both sides
- Add planted area and street furniture



Dexter at Carter Street

- Reduces crashes
- Discourages speeding
- Encourages commercial activity
- Enhances pedestrian experience

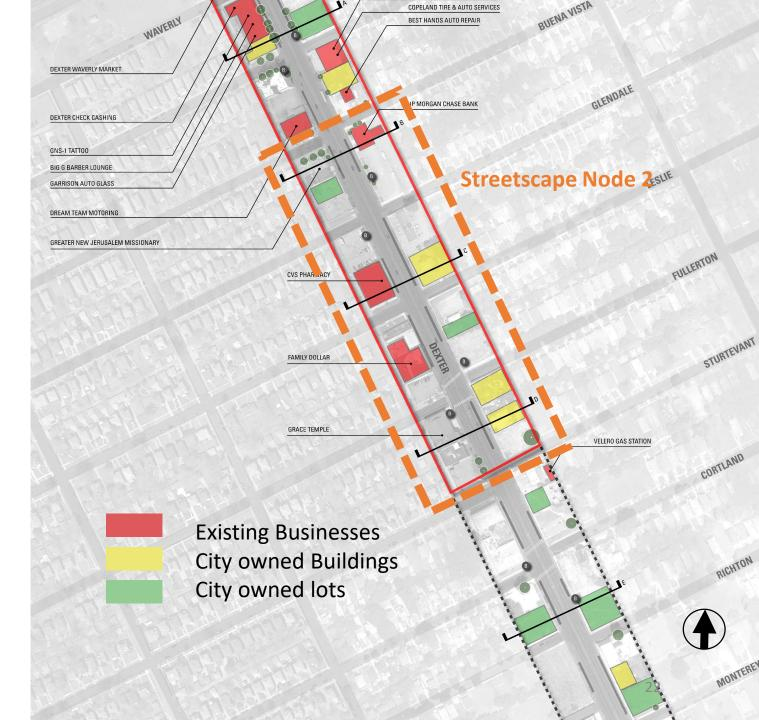
Dexter Avenue Node 1 Davison to Buena Vista



Which option do you prefer?

Dexter Avenue Existing Streetscape Node 1: Buena Vista To Sturtevant

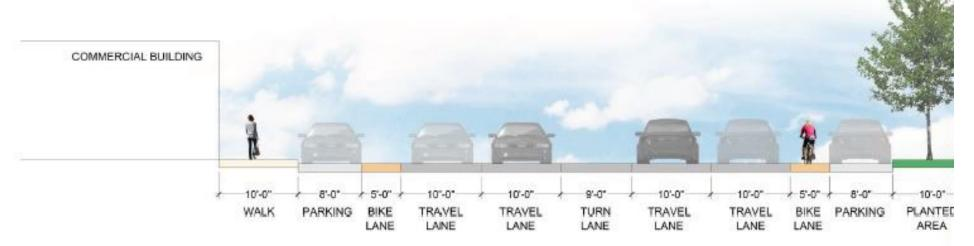
- Existing active businesses
- Three city owned buildings
- Two city owned lots
- Average sidewalks with set back storefronts
- Bike lanes
- Opportunity for murals at CVS and Family Dollar



Dexter Avenue Node 2 Existing Streetscape

II Trad

Dexter Streetscape – Node 2 Option 1 Enhancement of Existing Conditions



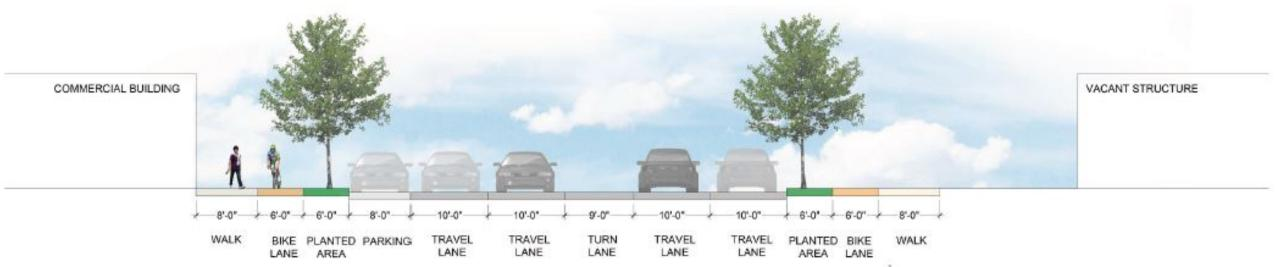
- Four lanes of traffic with turn lane
- Parking on both sides of street
- Unprotected bike lane
- Widen sidewalk on both sides
- Add planted area and street furniture



Dexter Streetscape – Noce 2 Option 1

H

Dexter Streetscape – Node 2 Option 2



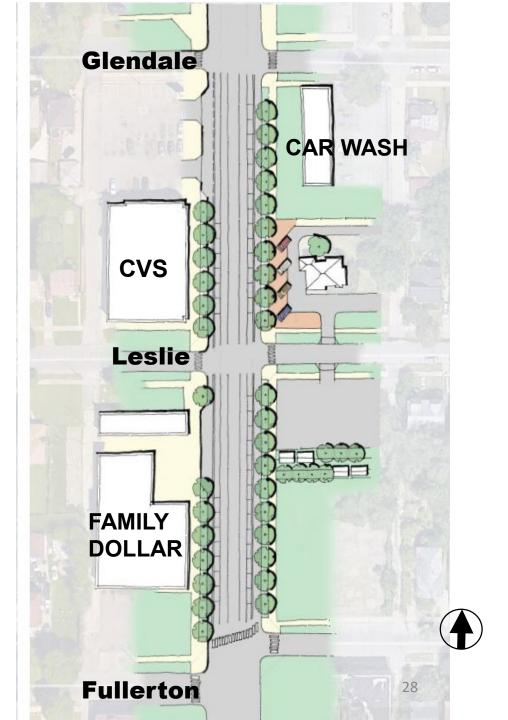
- Four lanes of traffic with turn lane
- Parking on west side of street
- Protected bike lane
- Planting area with trees and furniture

Dexter Streetscape – Node 2 Option 2 Protected bike lanes



Dexter Streetscape Node 2 Option 2 – Ariel View

- Two lanes of traffic with turn lane
- Parking on west side of street
- Protected bike lane
- Planting area with trees and furniture



Dexter Avenue Node 2 Buena Vista to Sturtevant

Which option do you prefer?

STREET-SCAPE

Russell Woods Neighborhood Gateways

Streetscape Ideas:

RUSSELL WOODS - SULLIVAN

Broadstreet at Davison, Detroit, MI

> Broadstreet/Davison masonry sign gateway

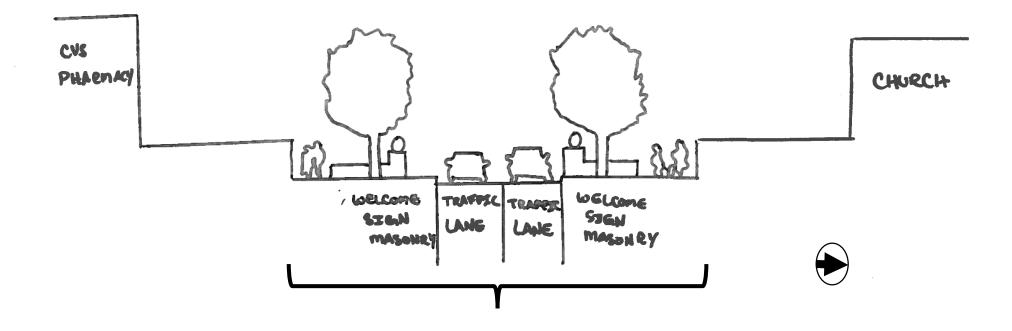
Streetscape Ideas:

Boston at Woodward, Detroit, MI

> Gateways to the Boston Edison neighborhood



Dexter at Glendale (Proposed)



97ft


Streetscape (Current):

LIQUOR

1 Design


Dexter at Davison, Detroit, MI

• Dexter/Davison Pillar



HOW DO YOU FEEL ABOUT HISTORIC DISTRICT GATEWAYS

STREET-SCAPE

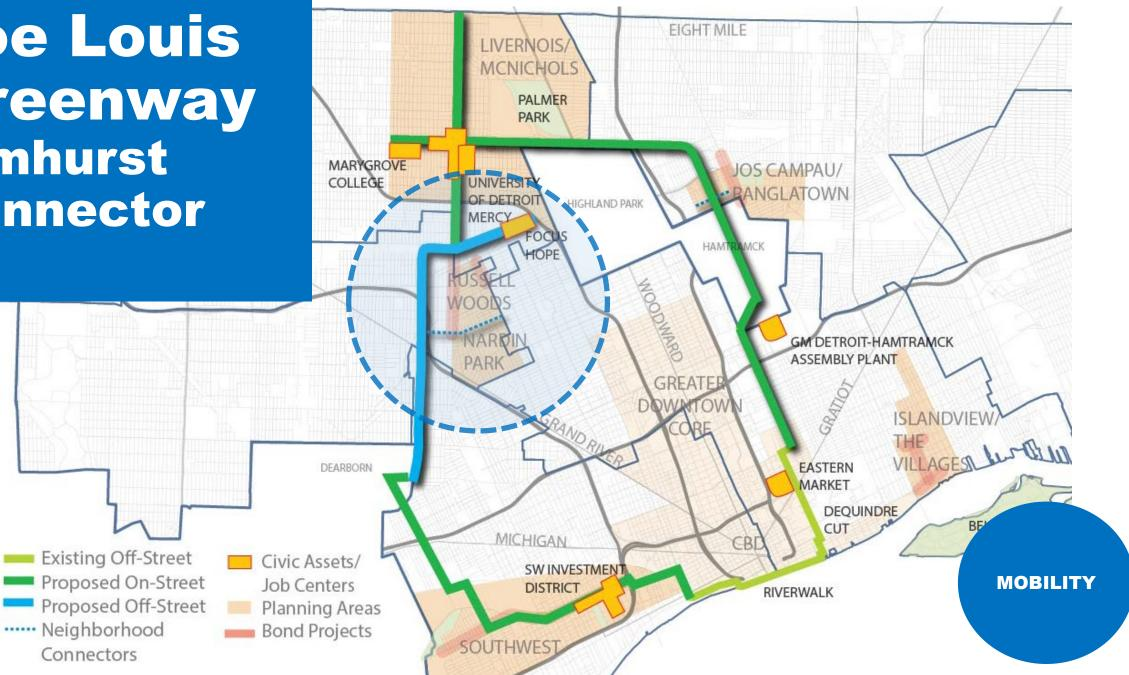


Greenway:

A network of open space, trails, and bike lanes for walking, jogging, biking and roller-blading that links neighborhoods and destinations such as parks, schools, libraries and shopping areas.



Joe Louis Greenway **Elmhurst** Connector



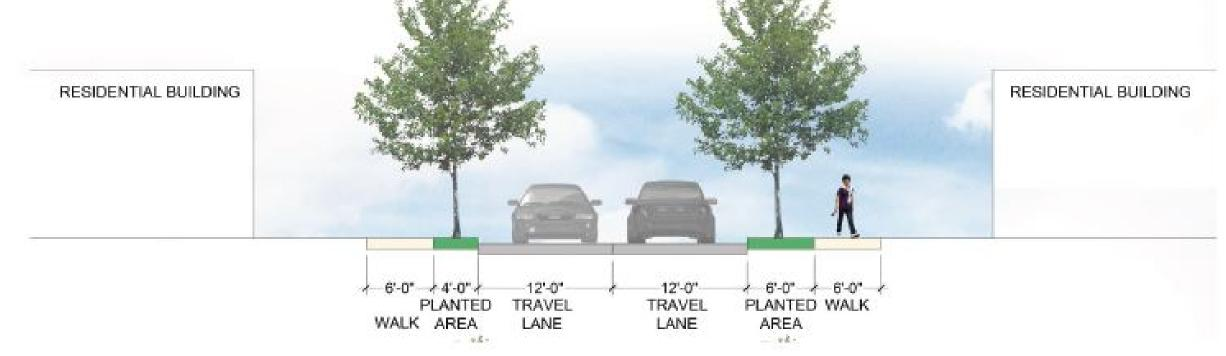
Joe Louis Greenway Timeline



Elmhurst Residential area Existing Streetscape



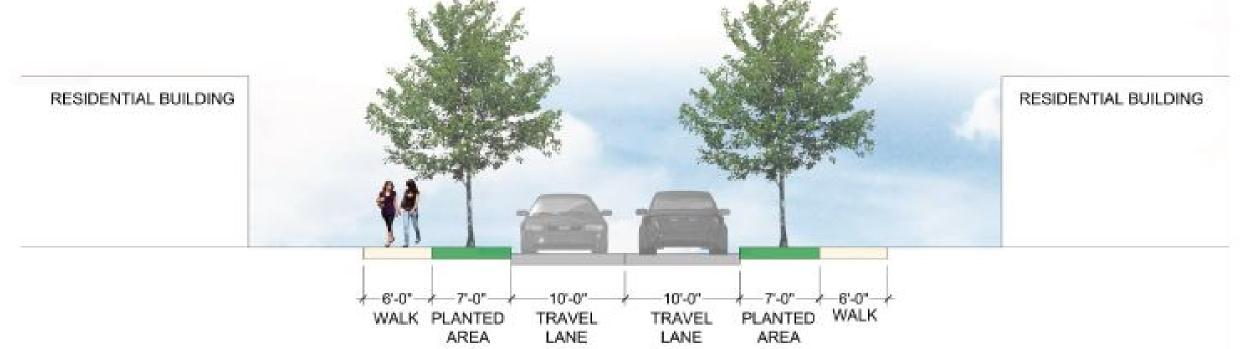
Elmhurst Residential area Option 1



- Wide traffic lanes
- Planting area
- Bikes share road with cars



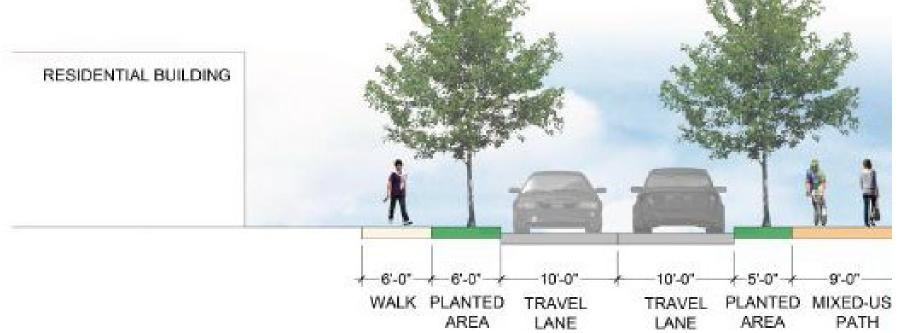
Elmhurst Residential area Option 2



- Narrow traffic lanes to slow traffic
- Enhanced planting area
- Bikes share road with cars



Elmhurst Residential area Option 3



- Narrow traffic lanes to slow traffic
- Enhanced planting area
- Bikes removed from road to shared mixed-use path

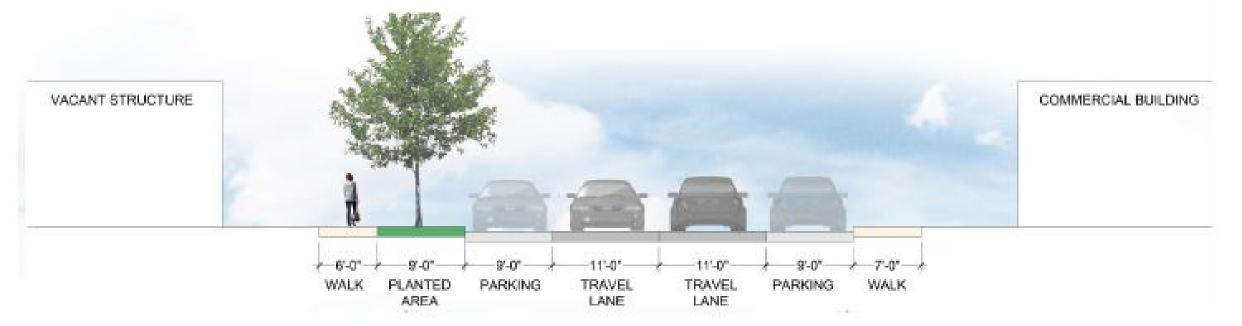
Elmhurst Avenue Residential

Which option do you prefer?

STREET SCAPE

Elmhurst Commercial area Existing Streetscape

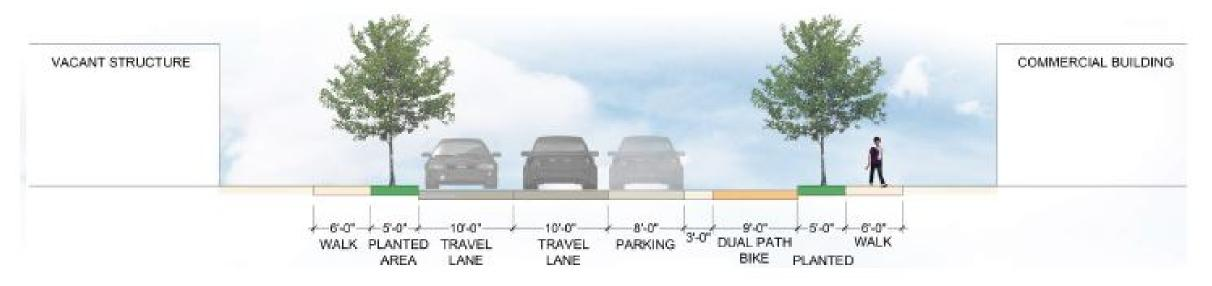
Elmhurst Commercial area Option 1: Existing



- Parking on both sides of the street
- Street trees on one side of street
- Bikes shared the road with cars



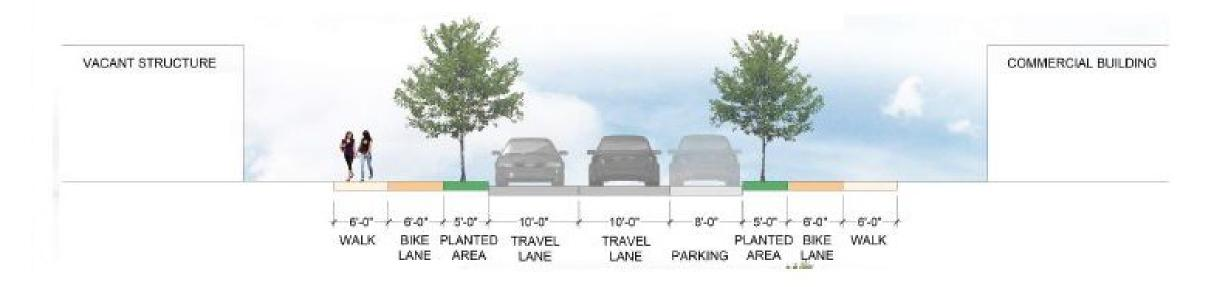
Elmhurst Commercial area Option 2



- Parking on east side of the street
- Street trees on both sides of street
- Bikes are off road and on shared use path with pedestrians



Elmhurst Commercial area Option 3: Existing



- Parking on east side of the street
- Street trees on both sides of street
- Bikes are off road and on bike paths



Elmhurst Avenue Commercial

Which option do you prefer?

STREET SCAPE

Russell Woods Neighborhood Gateways

Streetscape Ideas:

RUSSELL WOODS - SULLIVAN

Broadstreet at Davison, Detroit, MI

> Broadstreet/Davison masonry sign gateway


Streetscape Ideas:

Boston at Woodward, Detroit, MI

> Gateways to the Boston Edison neighborhood



Dexter at Glendale (Proposed)



97ft


Streetscape (Current):

LIQUOR

1 Design

Dexter at Davison, Detroit, MI

• Dexter/Davison Pillar



HOW DO YOU FEEL ABOUT HISTORIC DISTRICT GATEWAYS

STREET-SCAPE

STREETSCAPE + MOBILITY NOVEMBER 2018 FOCUS GROUPS FEEDBACK

Streetscape Node 1 and Node 2

- Residents want to see more crash data and bike lane information/benefits on the December 2018 boards
- Residents would like more information about showing a two way bike lane on one side of the street for Dexter Avenue
- Residents want to see if bulb outs could help slow traffic in areas and define parking
- Residents are concerned that eliminating a traffic lane may cause congestion at Dexter and Davison. Planners have discussed that it will slow traffic at the intersection and could prevent some of the crashes happening there.

Neighborhood Gateways

 Residents liked the idea of having gateways to the neighborhood not only to Russell Woods- Sullivan but also in Nardin Park